YES on Y Preserves Property that Save Mount Diablo Calls: "The Missing Beating Heart of Danville's Public Open Space System."

"Measure Y protects 93% of the property from development.

All the ridges, all the hills will be preserved. All the big oaks, a mile and a half of Green Valley Creek, over five miles of trails.

This property is literally the missing beating heart of Danville's public open space system and it will pull surrounding open space areas together into one much larger preserve."



Seth Adams, Land Conservation Director,
 Save Mount Diablo



Yes on Y 3494 Camino Tassajara, #219 Danville, CA 94506



Proudly printed on Forest Stewardship Council (FSC) certified, chlorine-free and 100% post-consumer waste recycled paper. PRESORT STD US POSTAGE PAID OAKLAND, CA PERMIT NO. 379

Y0Y_9

TAKE A TOUR/GET THE FACTS!

Join Seth SUN., FEB. 23 at 9 a.m. at Magee Preserve. Arrive by 8:30 a.m. Sign up at http://bit.ly/SMD-Special-Events



EBRPD Will Accept Magee Acres of Open Space to Expand Sycamore Valley Open Space Preserve

Endorsed by SAVE MOUNT DIABLO and the Leaders We Trust






Express






















VOTE YES ON Y BY MAIL OR ON TUES., MARCH 3.

Ad paid for by Yes on Y, a Coalition of Danville Environmental and Community Leaders; Committee major funding from Davidon Homes

<u>"YES on Y provides the highest net conservation gain for families of any housing development *Save Mount Diablo* has been involved with in almost 50 years to preserve the land around Mount Diablo. That's why *Save Mount Diablo Is Saying YES on Y.*"</u>

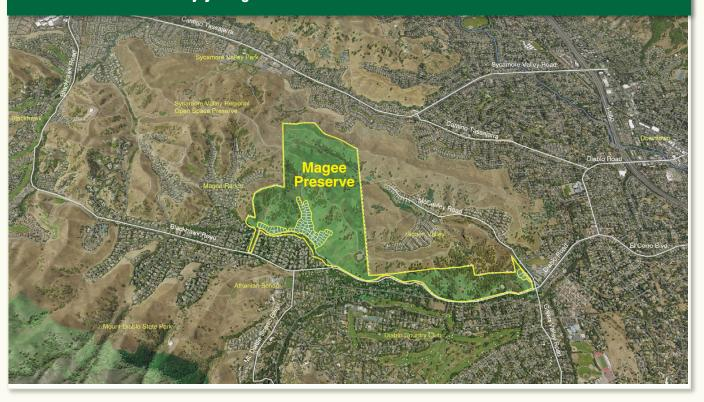
— Seth Adams, Save Mount Diablo



Your YES Vote Means...

- Rezones to prevent development on 93% of the property
- Restricts 69 homes to 7% of the property
- → 69 homes not visible from Diablo and Blackhawk Roads
- First traffic improvements on Diablo Road in decades
- → Permanently protects 93% of the property from development
- Provides additional fire evacuation roads
- Provides land for Diablo Road improvements
- **EBRPD** owns and permanently protects 90% of the new public open space
- Over 5 miles of new public trails added
- Open to Danville families for their use and enjoyment
- Connects Sycamore Valley Open Space to Mount Diablo State Park
- No road entrances onto narrow Diablo Road
- → Protects and restores 1.5 miles of Green Valley Creek
- → Provides land along Diablo Road to improve bike safety
- No impacts to schools because school population is declining

Magee Preserve is the last and largest remaining unprotected property left in Danville and only YES on Y safeguards 93% of it from development and opens up the rest as open space for all of Danville to enjoy for generations to come.



A NO Vote Means...

- 100% of property remains threatened by development under current zoning
- → 78 homes allowed on the entire property
- → 78 highly visible homes scattered across the hillsides
- No traffic improvements on Diablo Road
- No permanent protections on the property
- No additional fire evacuation routes
- → No road improvements
- No new public open space created
- No new trails added
- No public access
- No public access
- → Multiple road entrances onto narrow Diablo Road
- → No new protections for Green Valley Creek
- → No bike safety improvements
- No impacts to schools because school population is declining

TAKE A TOUR/GET THE FACTS! Join Seth SUN., FEB. 23 at 9 a.m. at Magee Preserve. Arrive by 8:30 a.m. Sign up at http://bit.ly/SMD-Special-Events